

Open Source, Self-Service for Geospatial Data Exploration, Computation and Sharing

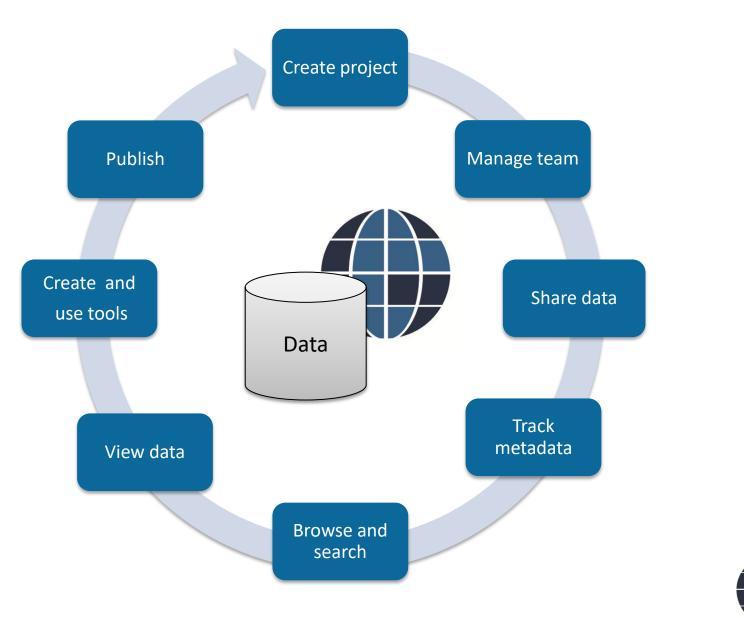
Carol Song, Ph.D. Purdue University

NSF DIBBs Workshop January 11-12, 2017



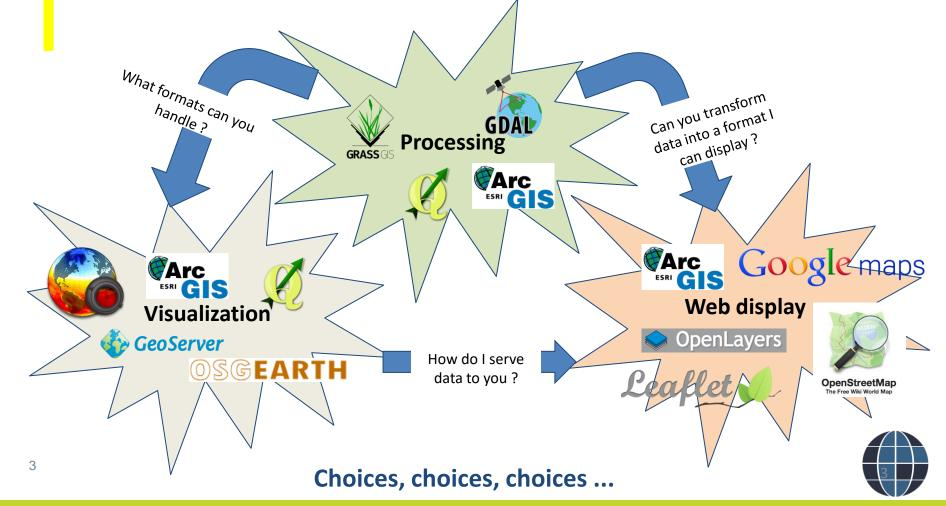
This work is supported in part by the NSF grant #1261727

Collaboration around data

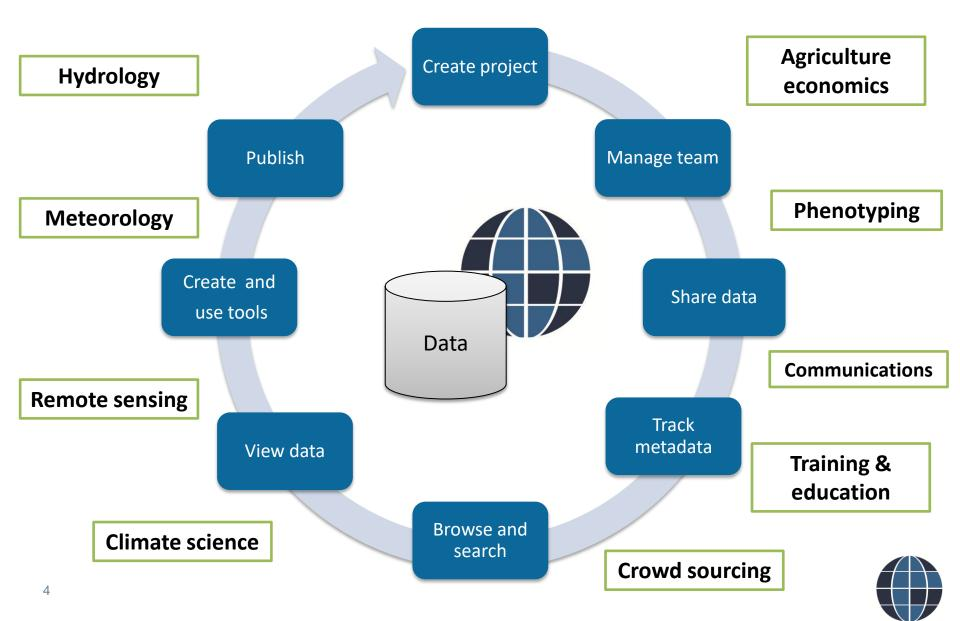


Software stack for spatial data

It is definitely not trivial to deal with geospatial data (processing, displaying, sharing, etc)



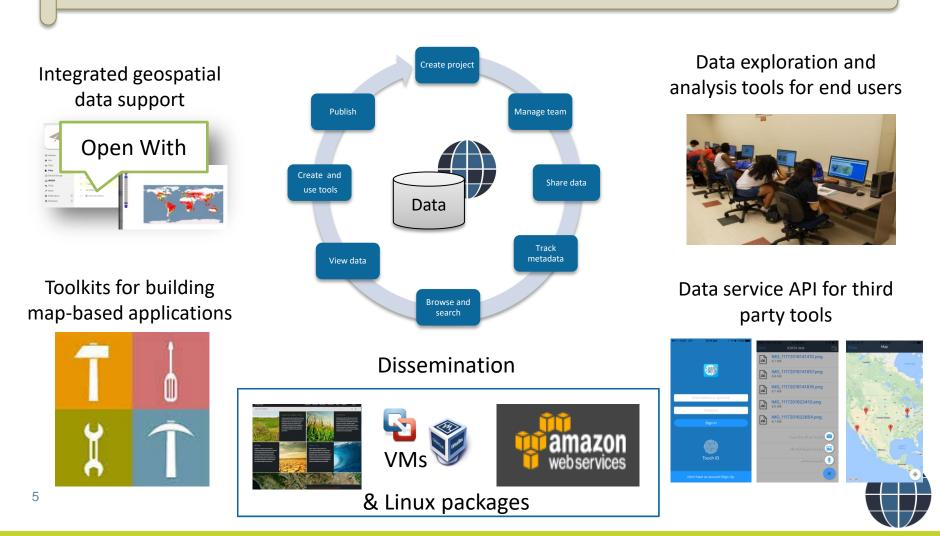
Collaboration around data



Significant Results

Open source, Self serve Platform for collaboration around geospatial data

hubzero



GABBs-enabled Scientific Applications

Witten	Weather Data Explorer			🔅 🗙 Terminate	rep for later				
Integration Integration Result: Predicted Cultivation Probability Integration Description Integration Integration Integration Integration Description Integration Integration Integration Integration Integration Description Integration Integration Integration Integration Integration Integration Integration	\$ Wintx 1.0				🕽 Input 🔸 🙆 Simulate				
Cochurden	25 01 29 20 41 27 45 15 49 52 51 01 55 20 55				Lat/Long: 20.531°, 5.512°				
Image: State of the left view project Processor Options Window Help Image: State of the left view project Processor Options Window Help Image: State of the left view project Processor Options Window Help Image: State of the left view project Processor Options Window Help Image: State of the left view project Processor Options Window Help Image: State of the left view project Processor Options Window Help Image: State of the left view project Processor Options Window Help Image: State of the left view project Processor Options Window Help Image: State of the left view project Processor Options Window Help Image: State of the left view project Processor Options Window Help Image: State of the left view project Processor Options Window Help Image: State of the left view project Processor Options Window Help Image: State of the left view project Processor Options Window Help Image: State of the left view project Processor Options Window Help Image: State of the left view project Processor Options Window Proceso				K /			::map0-countries: 31		and the second sec
Window Window Porch Porch Builder Window Porch Porch Builder Window Porch Porch Builder Window Porch Porch Builder Builder Porch Porch Porch Builder Builder Porch Porch Porch Porch Builder Builder Porch Porch Porch Porch Porch Builder Builder Porch Porch <td< td=""><td>C Sum File Edit V</td><td></td><td><u>O</u>ptions</td><td><u>W</u>indow <u>H</u>elp</td><td></td><td></td><td></td><td></td><td></td></td<>	C Sum File Edit V		<u>O</u> ptions	<u>W</u> indow <u>H</u> elp					
Arimeter	C Min 🔊 🔲 🛛 💥	🗈 🗈 👼 🛃 🗵	⊕, ⊖, ∣	N					1
Area Poundany	C SD Animation ×2008_06	AgMIP Tool 1.2.4	@ GEOS	SHARE			_ 0		
* Proti Are File Help * Mont Are File Help * March 2 * Second 2 * Detrict Chicage The Date * Second 2 * Detrict Chicage The Date * Second 2 * Second 2 Second 2						🍅 🛠 Terminate 🔹 Kee	n for later	2 3	_
Subci Cite Construction Con	INDOT Are File								
GeoBuld date block uur primary_type description location_description arter File 5-90-08 10:45:00 023XX W NORTH AVE 0610 BURGLARY ATTEMPT FORCIBLE ENTRY RESTAURANT False 5-90-08 00:20:00 052XX W ROSCOE ST 0630 BURGLARY ATTEMPT FORCIBLE ENTRY RESTAURANT False 5-90-08 10:30:00 043XX W LEXINGTON ST 0510 ASSAULT AOGRAVATED: HANDGUN SIDEWALK False 5-90-08 10:00:00 043XX W MOSCOE ST 0810 THEFT Overs #500 PARITMENT False 5-90-10 21:00:00 012XX N LEXINGLAVE 0810 THEFT Overs #500 PARITMENT False 5-90-10 21:00:00 013XX N LEXINGLAVE 0560 ASSAULT SIMPLE RESIDENCE False 5-90-90 80:30:00 013XX N LEXINGLAVE 0560 ASSAULT SIMPLE SIMPLE RESIDENCE False 5-90-90 80:30:00 013XX N LARAME AVE 2050 OHER OFFENSE INFRICAME TO VICTING IDENTFICA STREET True False False 5-90-90 80:30:00 014XX W HADDON AVE 031	C Sub-Di 😟								
Ife Is-09-08 10:45:00 023XX W NORTH AVE 0610 BURGLARY FORCIBLE ENTRY RESTAURANT Faise S-09-08 00:20:00 052XX W ROSCOE ST 0630 BURGLARY ATTEMPT FORCIBLE ENTRY RESTAURANT Faise S-09-08 02:20:00 052XX W ROSCOE ST 0630 BURGLARY ATTEMPT FORCIBLE ENTRY RESTAURANT Faise S-09-08 12:30:00 044XX W LEXINGTON ST 51A ASSAULT OVER \$500 DIEWALK Faise S-09-10 21:00:00 032X X W MADEL ST 1130 DECEPTIVE PRACTICE OVER \$500 PARTIMENT Faise S-09-10 13:00:00 012X X N LARAME AVE 2820 OTHER OFFENSE HARASSMENT BY TELEPH RESIDENCE Faise S-09-10 13:00:00 012X X N LARAME AVE 2920 OTHER OFFENSE HARASSMENT BY TELEPH BESIDENCE Faise S-09-10 13:00:00 012X X N LARAME AVE 2320 ROBBERY STRONGARM - NO WEAPON ALLEY Faise True S-09-08 18:50:00 013X X S CICEO AVE 0321 ROBBERY STRONGARM - NO WEAPON ALLEY Faise Faise Faise Faise Faise Faise			iucr	primary type	description	location description			
L:00-08 10:45:00 023XX W NORIH AVE 0510 BURGLARY FORCIBLE ENTRY RESTOURANT FOR CIBLE ENTRY RESIDENCE FOR CH/HALL Folse Folse CIBLE FOR CH/HALL FOLSE FOR CH/HALL FOR CIBLE FOR CH/HALL FOLSE FOR	and the second se								
15-09-02 13:30:00 048X W LEXINGTON ST 051 ASSAULT AGGRAVATED: HANDGUN SIDEWALK False 15-09-02 23:00:00 048X W ROSCOE ST 0810 THEFT OVER \$500 APARTMENT False 15-09-10 12:00:00 032X N CENTRAL AVE 0810 THEFT OVER \$500 APARTMENT False 15-09-10 13:00:00 01XX N LARAMIE AVE 2825 OHSAULT OVER \$500 APARTMENT False 15-09-10 13:00:00 01XX N LARAMIE AVE 2825 OHSAULT SIDEWALK False 15-09-10 13:00:00 01XX N LARAMIE AVE 2825 OHSAULT OVER \$500 APARTMENT False 15-09-10 02:00:00 01XX N S KARLOV 1550 OHSAULT SIDEWALK False 15-09-10 02:00:00 01XX N LARAMIE AVE 2825 OHSAULT SIDEWALK False 15-09-00 01:00 01XX N S KARLOV 1550 OHSAULT SIDEWALK FALSE 15-09-00 01:00 01XX N LARAMIE AVE 2825 OHSAULT SIDEWALK FALSE 15-09-00 01:00 01XX N LARAMIE AVE 2825 OHSAULT SIDEWALK FALSE 15-09-00 01:00 01XX N LARAMIE AVE 2825 OHSAULT SIDEWALK SIDEWALK FALSE 15-09-00 01:00 01XX N LARAMIE AVE 2825 OHSAULT SIDEWALK SIDEWALK FALSE 15-09-00 01:00 01XX N LARAMIE AVE 2825 OHSAULT SIDEWALK SIDEWALK FALSE 15-09-00 01:00 01XX N LARAMIE AVE 2825 OHSAULT SIDEWALK SIDEWALK SIDEWALK FALSE 15-09-00 01:00 01XX N LARAMIE AVE 2320 CIMINAL DAMAGE CIMINAL DEFACEMENT DAY CARE CENTER False 15-09-00 01:00 01XX N WHADDON AVE 314 ROBBERY ARED: HANDGUN SIDEET TIET TIE 15-09-00 01:00 01XX N W HADDON AVE 314 ROBBERY ARED: HANDGUN SIDEET TIET TIE 15-09-00 01:00 01XX N W HADDON AVE 314 ROBBERY ARED: HANDGUN SIDE TIET TIET TIE 15-09-00 01:00 01XX N W HADDON AVE 314 ROBBERY ARED: HANDGUN SIDE TIET TIET TIE 15-09-00 01:00 01XX N W HADDON AVE 314 ROBBERY ARED: HANDGUN SIDE TIET TIET TIET TIES BERWYN BERWYN CICCOF WERK FOR THE FALSE SIDE TIET TIET TIET TIES FALSE SIDE TIET TIET TIES FALSE SIDE TIET TIES FALSE SIDE TIET TIES FALSE SIDE TIET TIES FALSE SIDE	15-09-08 10:45:00	023XX W NORTH AVE	0610 BUF	RGLARY	FORCIBLE ENTRY	RESTAURANT	False		7100
Is-09-08 23:00:00 048X XW ROSCOE ST 0810 THEFT OVER \$500 APARTMENT False Is-09-10 21:00:00 012XX W MAPLE ST 1130 DECEPTIVE PRACTICE OVER \$500 APARTMENT False Is-09-10 21:00:00 012XX N LARAME AVE 0810 THEFT OVER \$500 APARTMENT False Is-09-10 21:00:00 012XX N LARAME AVE 2825 OTHER OFENSE SIMPLE PREVIDENCE False Is-09-08 20:30:0 01XX X N LARAME AVE 2825 OTHER OFENSE SIMPLE STRUCTING IDENTFICA STRUCTING IDENTFICA STRUCT NIG IDENTFICA False Is-09-08 20:30:0 01XX X MILWAUKEGA AVE 1305 OTHER OFENSE STRUCT NIG IDENTFICA STRUCT NIG IDENTFICA STRUCT NIG IDENTFICA STRUCT NIG IDENTFICA STRUCT NIG AVE AVE STRUCT NIG IDENTFICA STRUCT NIG AVE AVE STRUCT NIG AVE AVE AVE STRUCT NIG AVE AVE AVE STRUCT NIG AVE AVE AVE AVE AVE AVE STRUCT NIGAW - NO WEAPON STREET False Time STREET False STREET False STREET False STREET False STREET False STREET False STREET False <t< td=""><td>Lat/Long: 40 794</td><td></td><td></td><td></td><td></td><td></td><td>False</td><td></td><td>/100+</td></t<>	Lat/Long: 40 794						False		/100+
Bisolenic 17:10:00 001XX M MAPLE ST 1130 DECEMPTIVE PRACTICE FRAUD OR CONFIDENCE RESIDENCE Faise PARKING LOT/GARAGE(NO Faise PARKING 10:0XX N LARAME AVE 2825 OTHER OFFENSE HARASSMENT BY TELEPH RESIDENCE PORCH/HALL Faise IS:00:00 015XX S CENTRAL PARK 0560 ASSAULT SIMPLE RESIDENCE PORCH/HALL STREET True IS:00:00 015XX S CICERO AVE 3731 INTERFERENCE WITH PUBL 0BSTRUCTING IDENTRICA STREET True IS:00:00 013XX N CHICAGO AVE 4510 OTHER OFFENSE PROBATION VIOLATION STREET True IS:00:00:00 013XX N CHICAGO AVE 4510 OTHER OFFENSE PROBATION VIOLATION STREET True IS:00:00:00 013XX N CHICAGO AVE 4510 OTHER OFFENSE PROBATION VIOLATION STREET True IS:00:00:00 044XX W HADDON AVE 031A ROBBERY ARMED: HANDGUN STREET Faise PROBATION VIOLATION STREET TRUE Faise PROBATION VIOLATION STREET Faise PROBATION VIOLATION STREET TRUE Faise PROBATION VIOLATION STREET FAISE PROBATION VIOLATION	15-09-08 13:30:00								
15-09-10 21:00:00 032XX N CENTRAL AVE 0810 THEFT OVER \$500 PARKING LOT/GARAGE(NO False 15-09-10 13:00:00 010XX N LARAMIE AVE 2825 OTHER OFFENSE HARASSMENT BY TELEPH False False False False 15-09-10 02:00:00 01XX S KARLOV AVE 3731 INTERFERENCE WITH PUBL SIMPLE SIMPLE STREET True 15-09-08 18:50:00 011XX S KARLOV AVE 3731 INTERFERENCE WITH PUBL STREET True False 15-09-09 00:01:00 010XX N MILWAUKEE AVE 1305 CRIMINAL DAMAGE CRIMINAL DEFACEMENT DAY CARE CENTER False 15-09-09 00:01:00 010XX N WILWAUKEE AVE 1305 CRIMINAL DAMAGE CRIMINAL DEFACEMENT DAY CARE CENTER False 15-09-09 06:30:00 044XX W HADDON AVE 311 ROBBERY RMED: HANDGUN STREET True 160.5 Berwyn Cicero P Wettree Q PARKING LOT/GARAGE(NO False False Wettree Wettree Q PARKING LOT/GARAGE(NO False STREET True 15-09-09 06:30:00 044XX W HADDON AVE							False	<u>ی ا</u>	isers in 🧼
IS-09-10 13:00:00 010XX N LARAMIE AVE 2825 OTHER OFFENSE HARASSMENT BY TELEPH RESIDENCE False IS-09-00 01000 015XX S CENTRAL PARK 0560 ASSAULT SIMPLE RESIDENCE PORCH/HALL False IS-09-08 18:50:00 011XX S KARLOV AVE 3731 INTERFERENCE WITH PUBL 0BSTRUCTING IDENTIFICA STREET True IS-09-09 00:01:00 003XX S CICERO AVE 0320 ROBBERY STRONGARM - NO WEAPON ALL DEFACEMENT DAY CARE CENTER False IS-09-09 00:01:00 010XX N MILWAUKEE AVE 1305 CIMINAL DAMAGE CIMINAL DEFACEMENT DAY CARE CENTER False IS-09-09 00:01:00 04XX W HADDON AVE 031A ROBBERY ARMED: HANDGUN STREET True IS-09-09 06:30:00 044XX W HADDON AVE 031A ROBBERY ARMED: HANDGUN STREET False Weit Motion of the offense of the offense offense for the offense for t	0						been seen and		
The solution of the second sec	RR						False	JA A	2016
Stop-08 18:50:00 011XX S KARLOV AVE 15:09:08 20:30:00 03XX S CICERO AVE 15:09:09 00:01:00 010XX N MILWAUKEE AVE 15:09:09 02:10:00 052XX w CHICAGO AVE 15:09:09 06:30:00 044XX w HADDON AVE 15:09:09 06:30:00 044XX w HADDON AVE 15:09:09 06:30:00 044XX w HADDON AVE 13:08 CRIMINAL DAMAGE 15:09:09 06:30:00 044XX w HADDON AVE 13:08 CRIMINAL DAMAGE 10:00 00 00 00 00 00 00 00 00 00 00 00 00	12 10 10 10 20 20						5752		
To bold 201301:00 003XX S CICERO AVE 0320 ROBBERY STRONGARM - NO WEAPON ALLEY False 15-09-09 00:01:00 010XX N MILWAUKEE AVE 1305 CRIMINAL DAMAGE 4510 OTHER OFFENSE 031A ROBBERY STRONGARM - NO WEAPON ALLEY False True Formation violation street true False							500 0		
IS-09-09 00:01:00 IS-09-09 21:09:00 IS-09-09 06:30:00 IS-02XX W CHICAGO AVE IS-09-09 06:30:00 IS-0XX W HADDON AVE IS-09-09 06:30:00 IS-0XX W HADDON AVE IS-08-09 06:30:00 IS-0XX W HADDON AVE IS-08-09 IS-08-09 IS-02XX W HADDON AVE IS-08-09 IS-08-09 IS-02XX W HADDON AVE IS-08-09 IS-02XX W HADDON AVE IS-02XX W HADDON AVE IS-08-09 IS-02XX W HADDON AVE IS-02XX W HADDON IS-02XX W HADD	AL Mar							ଚୀ 🛛 🥧	
15-09-09 21:09:00 15-09-09 06:30:00 044XX W HADDON AVE 15-09-09 06:30:00 15-09-09 15-09-0							82-3	_	\sim
15-09-09 06:30:00 044XX W HADDON AVE 031A ROBBERY ARMED: HANDGUN STREET False	Ch 16						2265		
Hest 29h St. 22 Cicero O O O O O O O O O O O O O O O O O O O	15-09-09 06:30:00	044XX W HADDON AVE	031A ROE	BBERY	ARMED: HANDGUN	STREET	False		
Hest 29h St. 22 Cicero O O O O O O O O O O O O O O O O O O O			Wast			-			
West 26th St. We			•			41	and the second sec		
West 28th St 2	-700-	ACCOUNTS OF A COUNTRY OF A COUN	Ŷ	♀ ₀ ↓ ♀	Conversion Transmission	9.00	ors		
		Cice	ero o o	West		33		96K	
West 31st St West 31st St VISITORS	herville	West 31st St	P	Y	9 0 J Y			visitors	
Riverside West 31st St. West 3	Manvill Riverside				West 35th St	<u> </u>		VISICOIS	
Id 34 Pershing Rd Stickney O O O O O O O O O O O O O O O O O O O		Stickney	-	o Y	2 ÿ 0	9 0 A		a year	
			-		Contraction of Contra				
6 Vest 47th St	6	o Forest View	Wes	st 47th St	NASHL				
				A Steel 2.3 Parts	301	52			

GABBs Team





















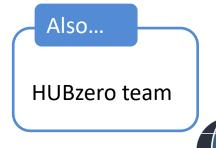












Questions, suggestions, and feature requests are welcome!

Contact: <u>carolxsong@purdue.edu</u> Project: <u>http://mygeohub.org/groups/gabbs</u> Production site: <u>http://MyGeoHub.org</u>

Sign up at MyGeoHub.org and Try GABBS!



This work is supported in part by the NSF grant #1261727

